

LEGEND



CURRENT PHASE HANGAR DEVELOPMENT

PHASE 1 RUNWAY PROPERTY ACQUISITION

PHASE 1 RUNWAY AND TAXIWAY DEVELOPMENT

MoDS NRA # 2011-ASO-890-NRA

ULTIMATE PHASE PROPERTY ACQUISITION FOR RUNWAY DEVELOPMENT

ULTIMATE PHASE RUNWAY AND TAXIWAY DEVELOPMENT

ULTIMATE PROPERTY ACQUISITION

FUTURE AIRPORT TERMINAL PARKING DEVELOPMENT

FUTURE GA APRON DEVELOPMENT

FUTURE HANGAR DEVELOPMENT

FUTURE APRON DEVELOPMENT

FUTURE ROADWAY AND PARKING DEVELOPMENT

ULTIMATE RUNWAY PROTECTION ZONE (RPZ)

ULTIMATE RUNWAY SAFETY AREA

ULTIMATE RUNWAY OBJECT FREE AREA

ULTIMATE OBJECT FREE ZONE

RUNWAY OBJECT FREE AREA/BUILDING RESTRICTION LINE ---OFA/BRL---

ULTIMATE RUNWAY SAFETY AREA/OBJECT FREE ZONE -RSA/OFZ-

AIRPORT PROPERTY LINE

PHASE 1 AIRPORT PROPERTY LINE

ULTIMATE AIRPORT PROPERTY LINE



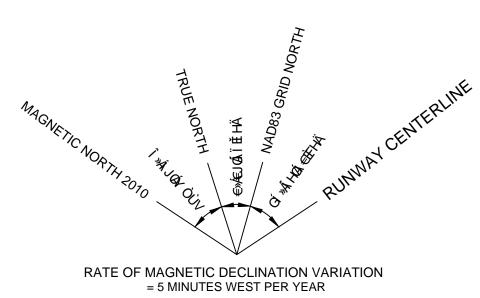
ULTIMATE DEPARTURE RUNWAY PROTECTION ZONE (DRPZ)


ULTIMATE BUILDING RESTRICTION LINE

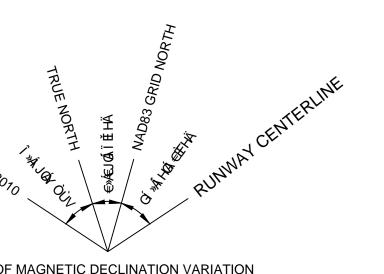
AIRPORT BUILDING

AIRPORT BUILDINGS

BUILDING NO.	NAME	TOP ELEVATION
1	Airport Passenger Terminal	56.8
2	Air Traffic Control Tower (ATCT)	80.7
3	Airport Rescue and Fire Fighting (ARFF)	Unknown
4	Civil Air Patrol (CAP)	48.5
5	Fixed Base Operation (FBO)	50.9
6	Hangar	52.8
7	T-hangar	50.9
8	T-hangar	50.9
9	T-hangar	35.3
10	T-hangar	35.4
11	Abandoned ARFF Facility	45.6
12	Storage Building	28.9
13	Airfield Electrical Vault	30.1
14	Hangar (Under Construction)	Not Available







FAA DISCLAMER

THE CONTENTS DO NOT NECESSARILY REFLECT THE OFFICIAL VIEWS OR POLICIES OF THE FAA. THE

ACCEPTANCE OF THIS PLAN BY THE FAA DOES NOT IN ANY WAY CONSTITUTE A COMMITMENT ON THE PART OF THE

UNITED STATES TO PARTICIPATE IN ANY DEVELOPMENT DEPICTED HEREIN NOR DOES IT INDICATE THAT THE PROPOSED DEVELOPMENT IS ENVIRONMENTALLY ACCEPT

-ABLE IN ACCORDANCE WITH APPROPRIATE PUBLIC LAWS.

CONDITIONALLY **APPROVED** FEDERAL AVIATION ADMINISTRATION ATLANTA AIRPORTS DISTRICT OFFICE

BEAUFORT COUNTY, SOUTH CAROLINA

GARY KUBIC

COUNTY ADMINISTRATOR

DATE: 9-7-11

REVISION DATE

HILTON HEAD ISLAND AIRPORT

DESCRIPTION

HILTON HEAD ISLAND, SOUTH CAROLINA 120 Beach City Road Hilton Head Island, SC 29926—2704 (843) 689—5400

Airport Layout Plan (Ultimate Development)

TALBERT & BRIGHT Columbia, South Carolina

DATE: September 6, 2011 | SCALE: 1 Inch = 300 Feet | SHEET: 4 OF 14